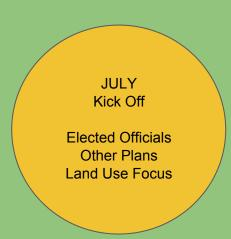
Where are we, and where are we going?

We've come quite a way!

JULY

Kick Off

Elected Officials
Other Plans
Land Use Focus

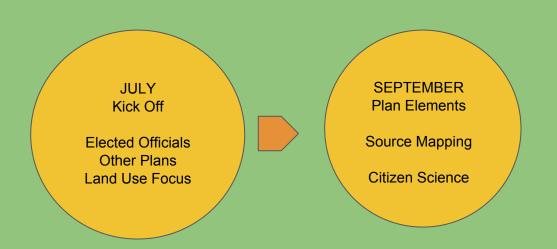


SEPTEMBER

Plan Elements

Source Mapping

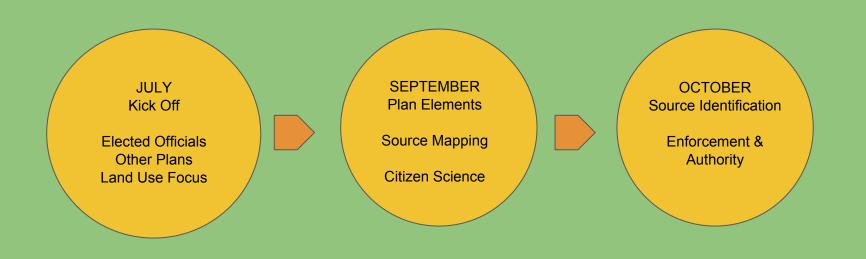
Citizen Science





Source Identification

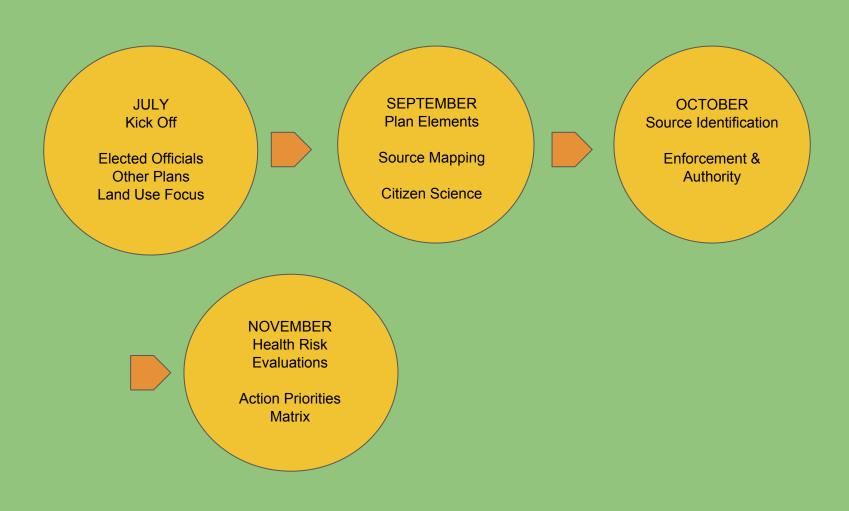
Enforcement & Authority



NOVEMBER

Health Risk Evaluations

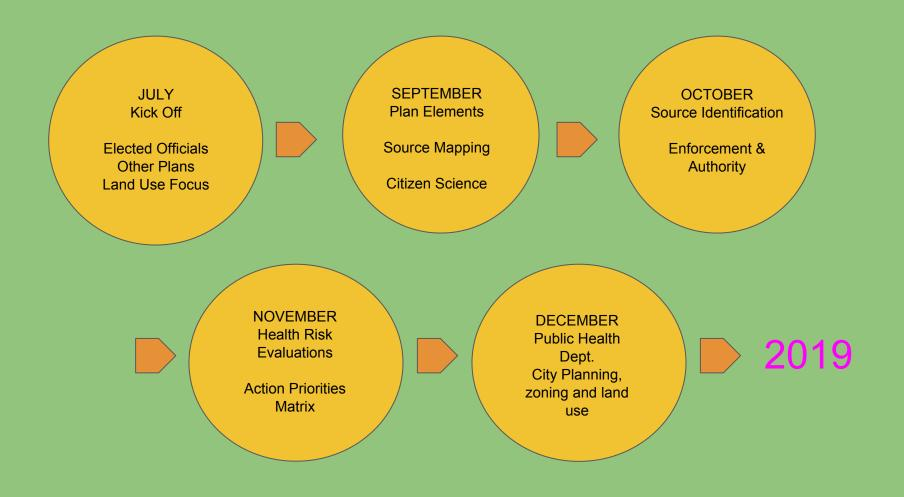
Action Priorities
Matrix



DECEMBER

Public Health Dept. Impacts of development

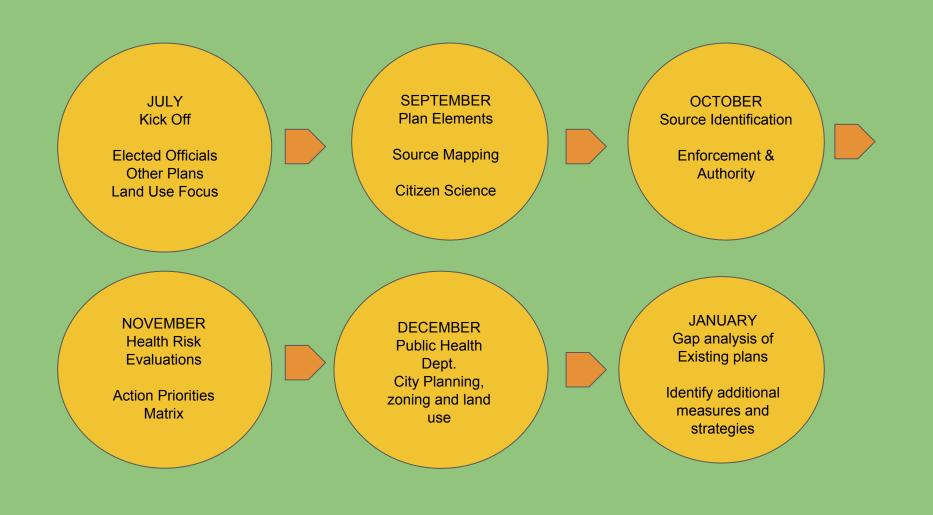
City Planning, zoning and land use impacts on health



JANUARY

Gap analysis of Existing plans

Begin to identify additional measures and strategies







Focus on "Impact Zones" to help us prioritize our strategies. Continuing to fill in the blanks left by other plans.







February Plus:

Special Steering Committee work session to examine BAAQMD air models and go deeper on our priority strategies for Impact Zones.





March:

Review our strategy list. Complete a draft set of strategies for BAAQMD to assess under the Ca. Environmental Quality Act (CEQA)



it's back to the future!

April:

Go deeper in our prioritization of community-specific strategies that will reduce *exposure* and health *risk* in our neighborhoods.





May and June:

Develop metrics for tracking progress and oversight of our plan. What comes after the plan is done? Certification by City and State. Advocating with our elected officials.